


Waterfalls and Lighthouses

ALGER FALLS



Height: 20' cascade Distance: Roadside GPS: N 46° 23.591

W 86° 38.883

DIRECTIONS: This roadside waterfall is at the M-28 and M-94 intersection east of Munising. INFO: Located right on M-28, this waterfall can be easily

missed because it's slightly hidden amongst the trees.

AU TRAIN FALLS



Distance: Short trail

DIRECTIONS: Drive M-94 west of Munising to Au Train -Forest Lake Rd and turn right. Driving north for a short distance (200 yds.) and then turn right on Power Dam Rd. Follow this winding dirt road and you'll see two different parking areas to view the upper and lower falls.

BRIDALVEIL FALLS



Height: 140' cascade Distance: Visible only from Lake Superior GPS: N 46° 30.527 W 86° 31.445

DIRECTIONS: Half mile east of Miners Castle on the Lake Superior shoreline.

INFO: Bridalveil Falls is best viewed from the water on Lake Superior. This is Michigan's tallest waterfall

CHAPEL FALLS



Height: 60' cascade Distance: 3-mile roundtrip trail GPS: N 46° 31.718 W 86° 26.745

DIRECTIONS: Drive 15 miles heading east of Munising on County Road H-58 until you reach Chapel Rd. Head north for 5 miles until you reach the parking area (limited parking). INFO: Marked walking trail (3 miles roundtrip) through beautifu forests and small hills until you reach the 60-foot falls.



ELLIOT FALLS



Height: 3' drop into Lake Superior Distance: Short trail GPS: N 46° 29.995 W 86° 31.904

DIRECTIONS: Follow H-58 east of Munising until you reach Miners Castle Rd. Drive 5 miles north until you reach a "Y" intersection and follow the road right. Turn right at next intersection and drive to end parking lot. Follow trail to L. Superior and waterfall is at end of beach

HORSESHOE FALLS



Height: 30' drop Distance: Short groomed trail

GPS: N 46° 24.175 W 86° 38.666

DIRECTIONS: From Munising, take M-28 east. Turn left on Prospect St. and drive two blocks. Following a left curve, continue driving one block to a parking lot. INFO: Spring-fed waterfall has over one million gallons of water flow over it daily. Private - admission charge.

LAUGHING WHITEFISH FALLS



Height: 100' cascade Distance: 20-minute

GPS: N 46° 23.038 W 87° 04.152

DIRECTIONS: Follow M94 west of Munising, through Chatham, until you reach Sundell Rd. Drive north until it turns gravel (seasonal mud) continue straight a 1/4 mile then turn right at the sign. Drive 1/4 mile to the parking lot INFO: Requires a daily or yearly vehicle MI state park pass.

MINERS FALLS



Height: 50' drop

Distance: 1.2-mile roundtrip path

PRNL

GPS: N 46° 28.475 W 86° 31.875

DIRECTIONS: Follow H-58 east of Munising until you reach Miners Castle Road. Drive 3.5 miles north until you reach a gravel road, turn right and follow 1 mile to parking

INFO: 77 steps to reach lower platform.

SUPERIORLAND 906-387-4530 remaxmunising.com

Residential • Waterfront Vacant Land • Commercial

MOSQUITO FALLS



Height: 8' drop Distance: 1.8-mile roundtrip hike

Height: 75' cascade

Distance: Short trail

GPS: N 46° 40.13 W 86° 00.84

DIRECTIONS: Drive 15 miles heading east of Munising on county road H-58 until you reach Chapel Rd. Head north for 5 miles until you reach the parking area.

DIRECTIONS: From Munising, drive east on H-58 heading

INFO: Following a short trail to the falls, the first viewing

platform is down a staircase with 169 steps.

INFO: Hiking trail through forest with small hills. River

flows over three drops with the largest being 8 feet.

MUNISING FALLS



Height: 50' drop Distance: .5-mile roundtrip paved trail

GPS: N 46° 25.369

DIRECTIONS: Located within the city of Munising, follow H-58 east until you reach Washington Street and turn left. Follow until you reach the Munising Memorial Hospital. and the Munising Falls Visitor Center parking area is across the street. INFO: Main platform is fully accessible.

ROCK RIVER FALLS



Height: 20' cascade Distance: 1.5-mile roundtrip hike

GPS: N 46° 24.668 W 86° 58.576

DIRECTIONS: Drive west on M-94 West until you reach the town of Chatham, Continue straight (north) at the intersection on Rock River Rd. for 3.3 miles. Turn left on FR-2276 (Sandstrom Rd.) and travel about 3.7 miles. Turn left on FR-2293. Unmarked Parking area is .7 miles on the left. Truly for the adventurous.

DLOCAL WATERFALLS!

From roadside to adventurous, here's a helpful guide and checklist to see them all!

ROADSIDE:

□ Scott Falls

EASY LEVEL (SHORT TRAIL):

☐ Horseshoe Falls

■ Wagner Falls

MEDIUM LEVEL (TRAILS W/ STAIRS OR HILLS):

☐ Elliot Falls

☐ Miners Falls (77 steps)

■ Mosquito Falls (1.8mi. roundtrip)

□ Spray Falls

Distance: Visible from Lake Superior or 8-mile roundtrip hike GPS: N 46° 33.48

Height: 70' drop

PRNL (N)

DIRECTIONS: 1.75 miles northeast of Chapel Beach. The shortest hike is an 8-mile, roundtrip hike from the Little Beaver Lake Campground. If hiking from the Chapel trailhead/parking area, it is a 10-mile roundtrip hike.

□ Alger Falls

■ Munising Falls

□ Au Train Falls

□ Laughing Whitefish Falls

☐ Sable Falls (169 steps)

MEDIUM-HARD LEVEL:

☐ Chapel Falls (3mi. roundtrip)


ADVENTUROUS:

☐ Rock River Falls

BEST VIEWED ON LAKE SUPERIOR:

□ Bridalveil Falls

SABLE FALLS



Height: 20' cascade Distance: Short groomed trail

GPS: N 46° 23.273 W 86° 38.824

right on to highway M-94 West. The fall's parking area is only 1/4 mile from the M-28 & M-94 West intersection. INFO: Gravel path to a viewing platform. Creek flows over numerous rock ledges to create a beautiful waterfall

SCOTT FALLS



Height: 10' drop Distance: Roadside

GPS: N 46° 26.223 W 86° 48.930

DIRECTIONS: Drive 10 miles west on M-28 from Munising until you see the roadside park on Lake Superior. The falls is slightly hidden on the south side of the road. INFO: This roadside waterfall is a straight drop of 10 feet and viewable from the road.



State Park, Manistiqué, MI

GPS: N 46° 00.286

DIRECTIONS: Drive east on M28 to Shingleton and then south on M94 to Manistique and US2. Travel west on US2 to Thompson and then north on M149 for 15 minutes. INFO: Short walking trail leads to natural spring pond that features a self-operated observation raft

SPRAY FALLS



Gitche Gumme

Date: 1874 Accessible: Yes

Millen-St.

Woodland Park

DIRECTIONS: Drive 12 miles west of Grand Marais to the Hurricane River Campground then 1.5 miles (walk) east. INFO: The Light Station was built in 1874 and a fog signal building was constructed in 1897. The light is now automated and guided tours typically run from June-August.

Braziel St Campground

Carlson

GRAND ISLAND HARBOR



W 86° 41.501

H58

Grand Marais Chamber of Commerce

(906) 494-2447 www.GrandMaraisMichigan.com

Copyright ©2023 by Explore Munising. All rights reserved. May not be reproduced or photocopied without prior written consent

Christmas near the "Welcome to Christmas" sign. INFO: Also known as the "Christmas Range Lights," it consists of ront and rear lights once used to guide ships into the shipping channel. The rear light was abandoned in 1969.

Office Museum



DIRECTIONS: Follow M-28 east out of Munising and turn



Date: 1867 water only


GPS: N 46° 27.404 W 86° 37.401

DIRECTIONS: Grand Island is located 1/2 mile from the mainland. INFO: The Grand Island East Channel Lighthouse started operation in 1867 and warned incoming vessels of the narrow passage into Munising Bay. There is no public access to the

Michigan's Largest



AU SABLE LIGHT STATION



GPS: N 46° 40.385

REAR RANGE LIGHT

Date: 1907 Accessible: Yes GPS: N 46° 26.212

DIRECTIONS: Drive M-28 west, between Munising and



Accessible: No, from





Date: 1856 Accessible: No, from water only

DIRECTIONS: Grand Island is located 1/2 mile from the mainland. INFO: This lighthouse stands atop a 175-foot cliff on Grand sland's north shore. The lighthouse is no longer operational and is privately owned. The only way to view this beautiful

GRAND ISLAND NORTH LIGHTHOUSE

GPS: N 46° 33.445 W 86° 39.362

structure is by air or water



⋖w

Chapel Basin

Accessible: No, viewable from street GPS: N 46° 24.885

W 86° 39.707

 \mathbf{B}_{γ}

Unpaved Access Road

Lake Superior

DIRECTIONS: 604 West Munising Avenue (M-28) INFO: This front and rear range lights still operates and assist ships entering the east channel of Munising Bay. The rear range light is located two blocks south at the end of Hickory Street.

Access Road

MELSTRAND

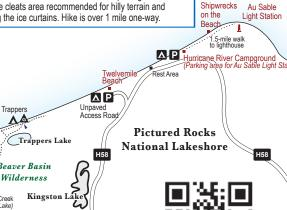
Rock River Canyon Wilderness.



Agate & History Museum Randolph St Morris S GRAND MARAIS -Wilson St



EBEN ICE CAVES (Winter Attraction) Eben Junction, MI



ExploreMunising W@Munising

(906) 387-5710

Everett St

Grand Sable Lake

The Dream Bean

Braziel SCampground Lake Superior Gitche Gumme Carlson St gate & History Museum Log Slide **GRAND MARAIS** P Grand Sable Lake to Seney

> Boat Launch/ rand Sable Dunes

Viewing Area



Amy Schieding 906-202-0340





DON'T MISS A VISIT TO **GRAND MARAIS!**

(906) 202-0795

The Eastern Gateway to Pictured Rocks National Lakeshore







Light Keeper's

Grand Marais

Harbor